

Volume 5

# 2023 Regional Flood Plan Appendices

Region 11 / Guadalupe

November 2023

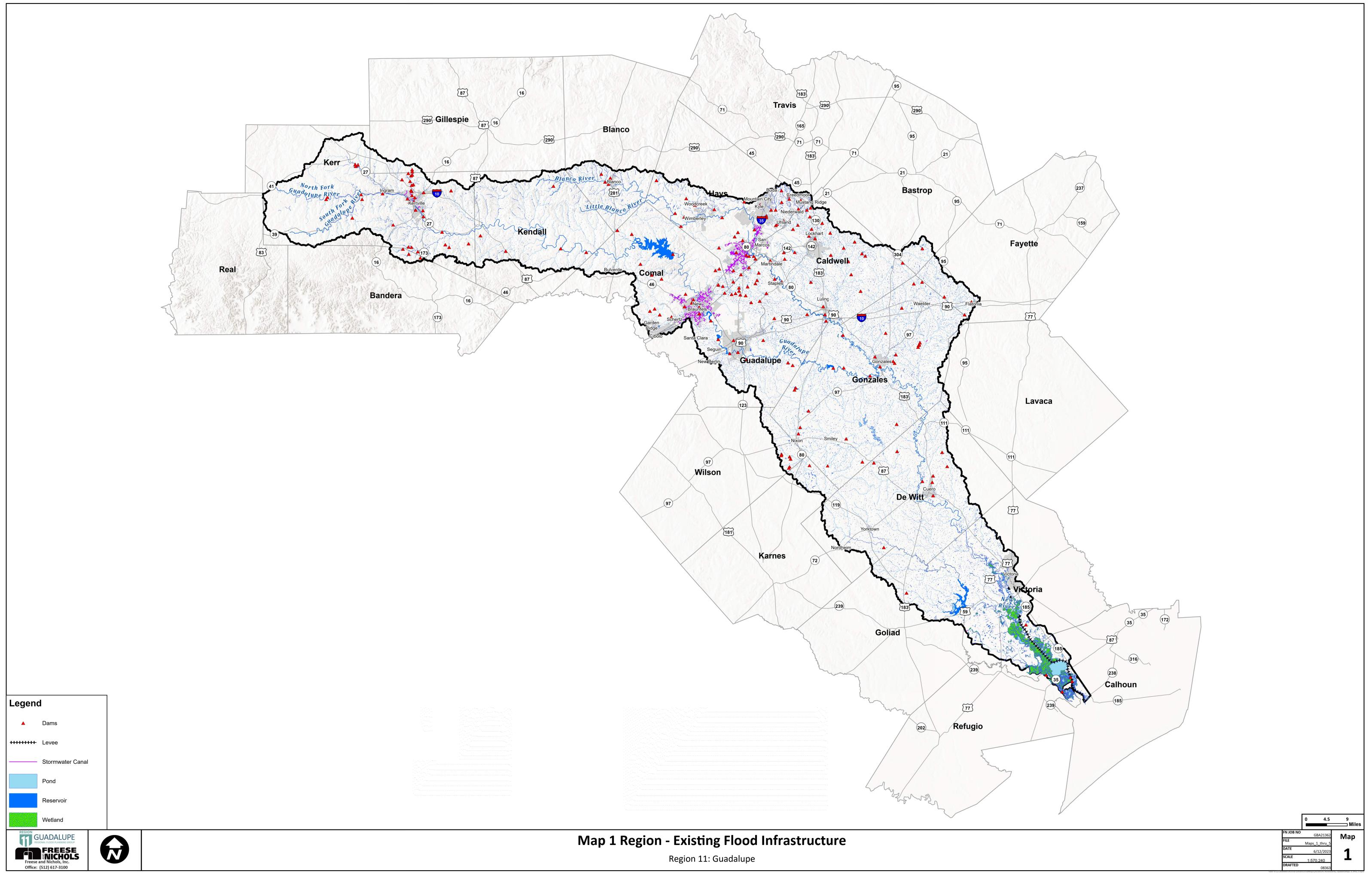
### **List of Appendices**

## Volume V – Maps 1, 2, 3

No.	Name
1-A	Map 1: Existing Flood Infrastructure
1-A	Map 3: Non-Functional or Deficient Flood Mitigation Features or Infrastructure
1-B	Map 2: Proposed or Ongoing Flood Mitigation Projects

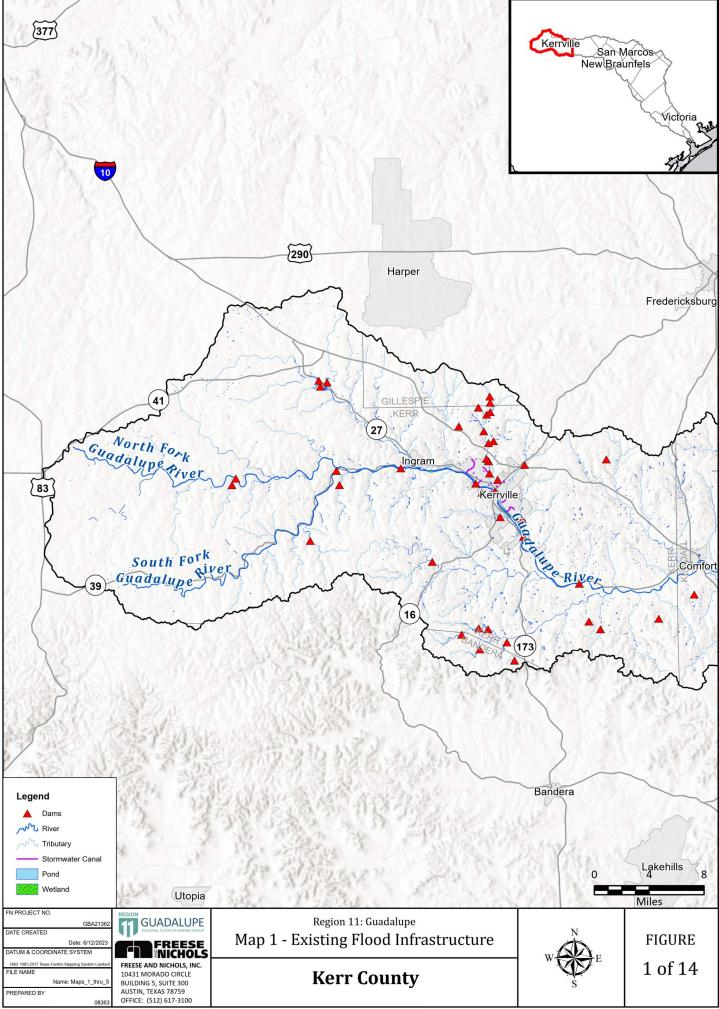
Appendix 1-A

Map 1: Existing Flood Infrastructure

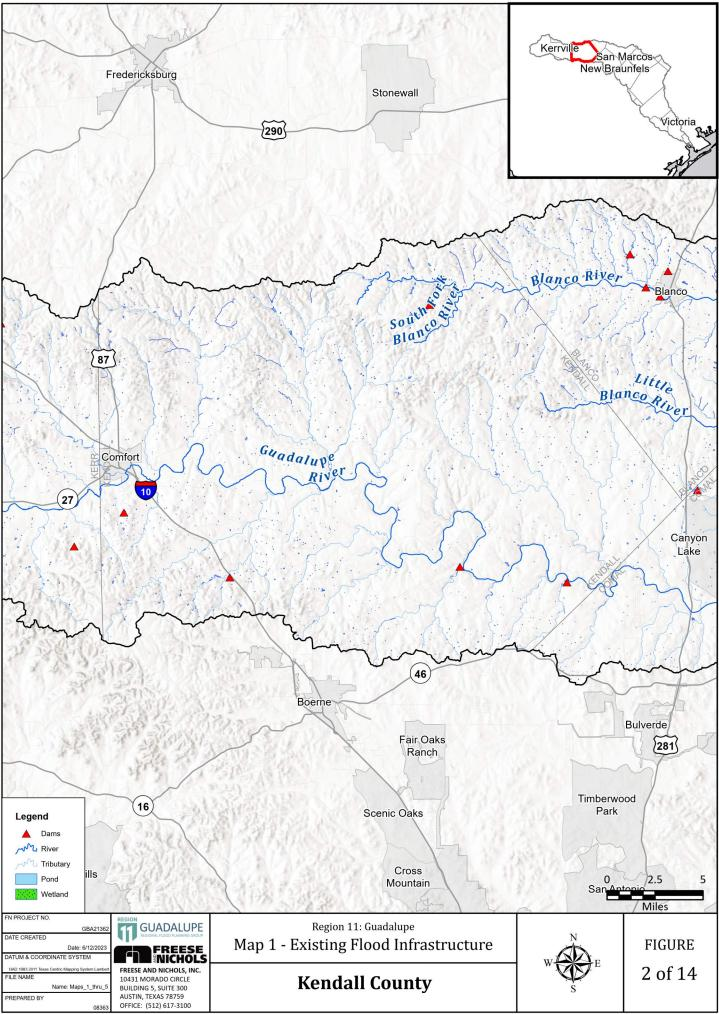




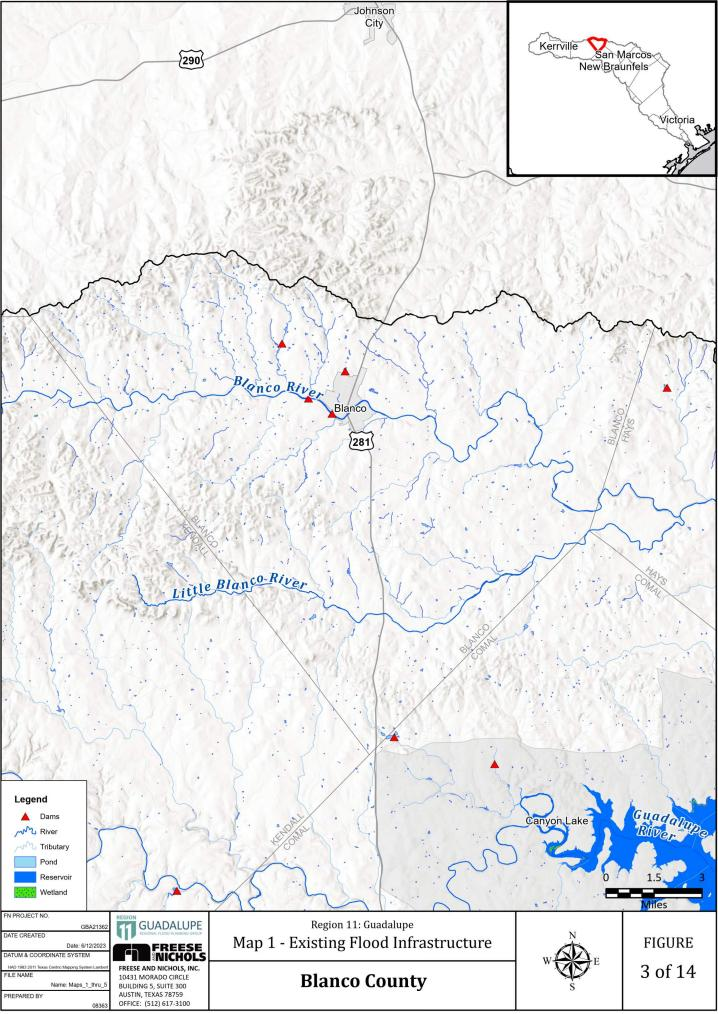
Path: H:\STORMWATER\Final Exhibits\FinalMaps\20230524\_Accessibility\_Update\Maps\_1\_thru\_5.aprx



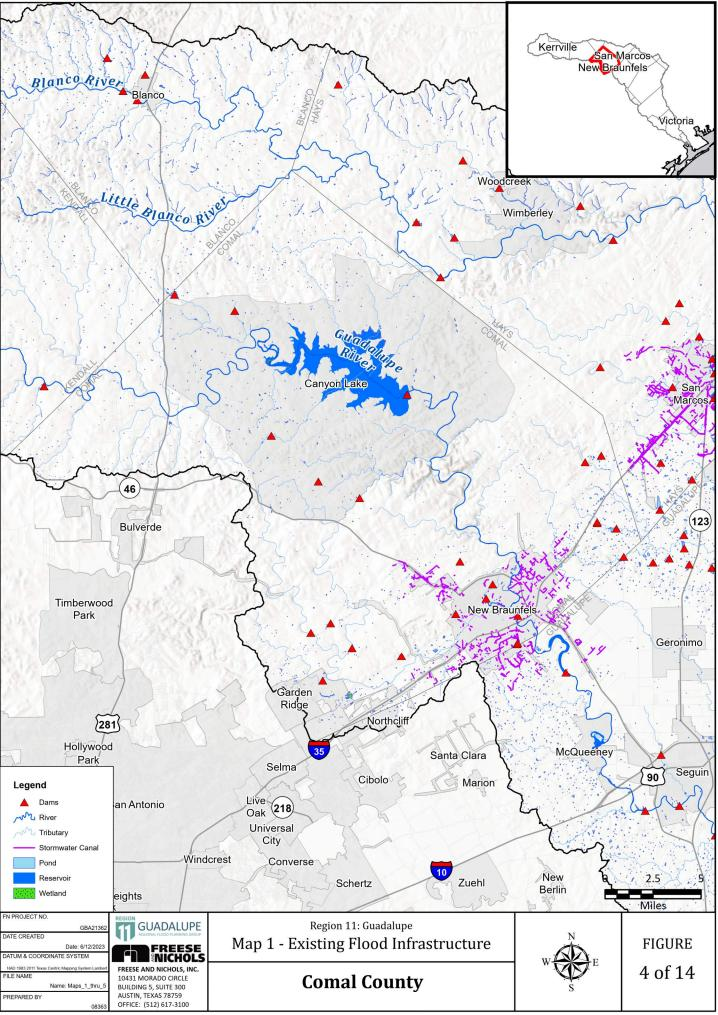
Path: H:\STORMWATER\Final Exhibits\FinalMaps\20230524\_Accessibility\_Update\Maps\_1\_thru\_5.aprx



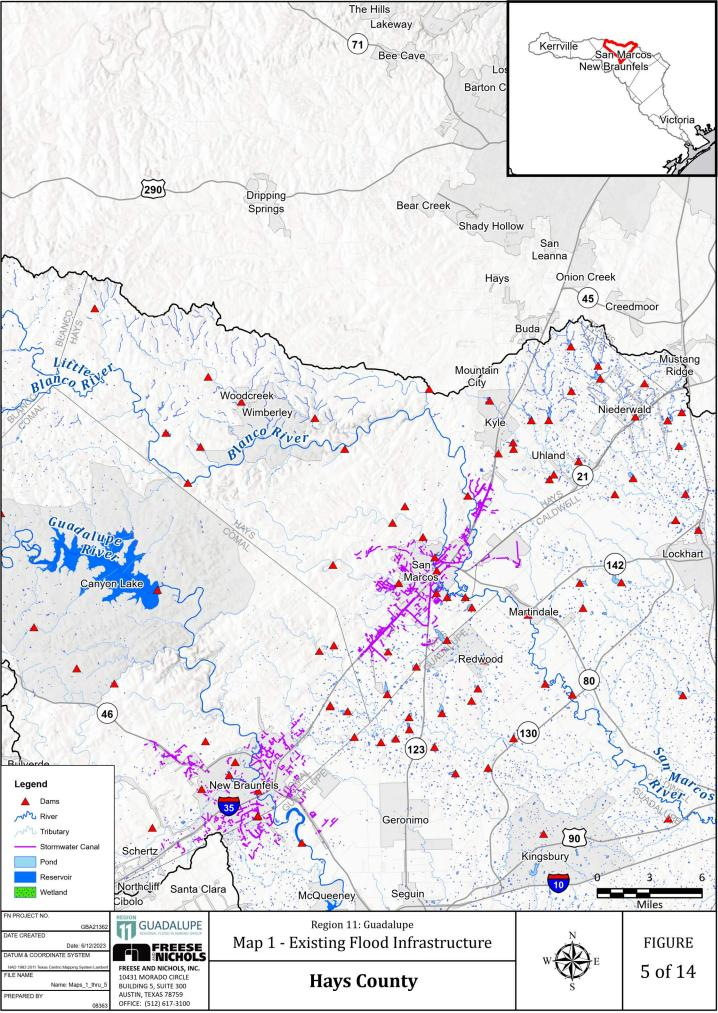
Path: H:\STORMWATER\Final Exhibits\FinalMaps\20230524\_Accessibility\_Update\Maps\_1\_thru\_5.aprx



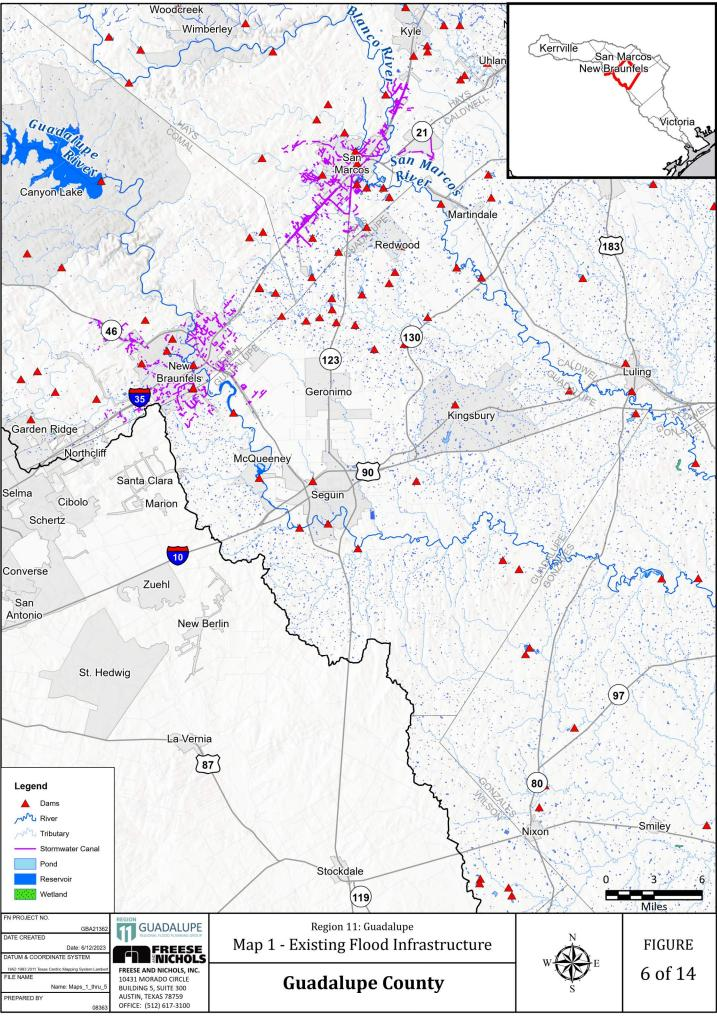
Path: H:\STORMWATER\Final Exhibits\FinalMaps\20230524\_Accessibility\_Update\Maps\_1\_thru\_5.aprx



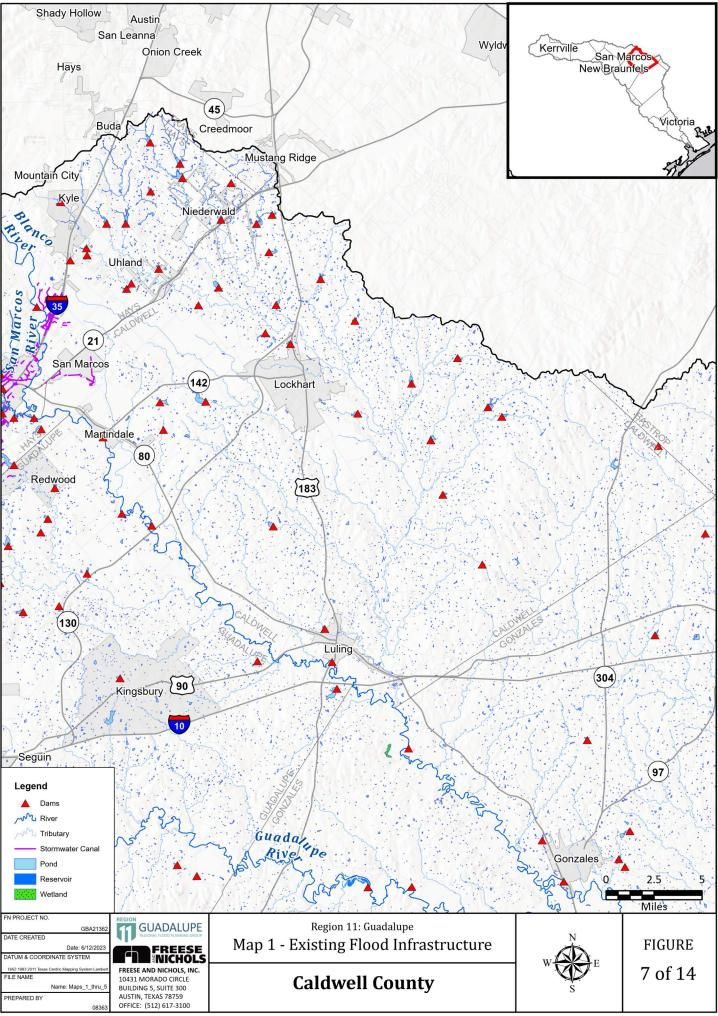
Path: H:\STORMWATER\Final Exhibits\FinalMaps\20230524\_Accessibility\_Update\Maps\_1\_thru\_5.aprx



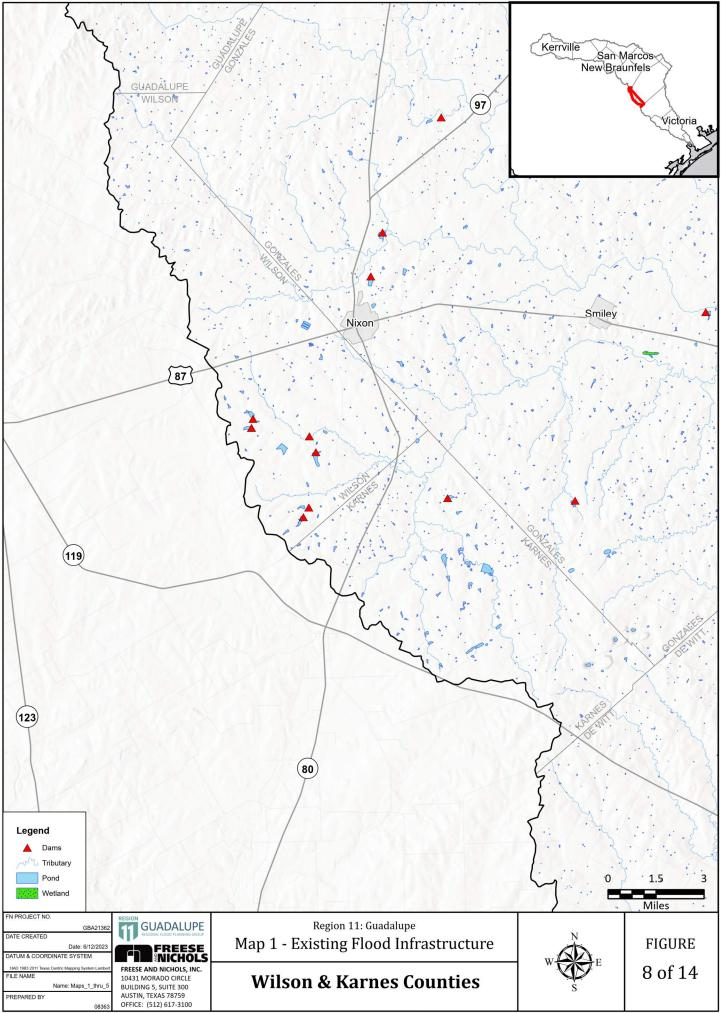
Path: H:\STORMWATER\Final Exhibits\FinalMaps\20230524\_Accessibility\_Update\Maps\_1\_thru\_5.aprx



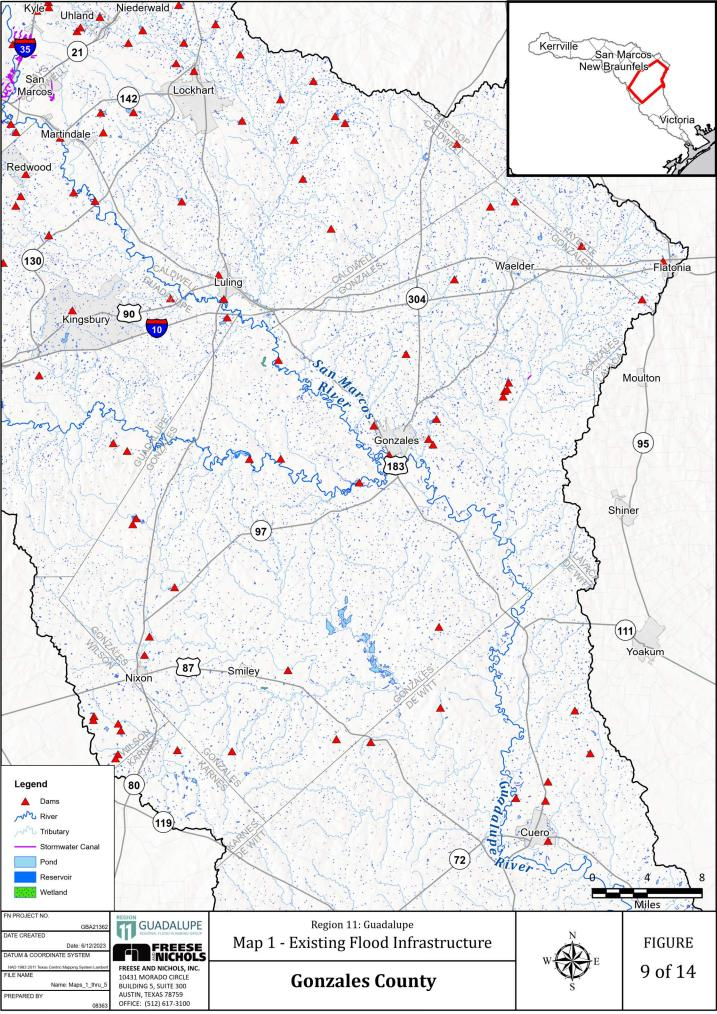
Path: H:\STORMWATER\Final Exhibits\FinalMaps\20230524\_Accessibility\_Update\Maps\_1\_thru\_5.aprx



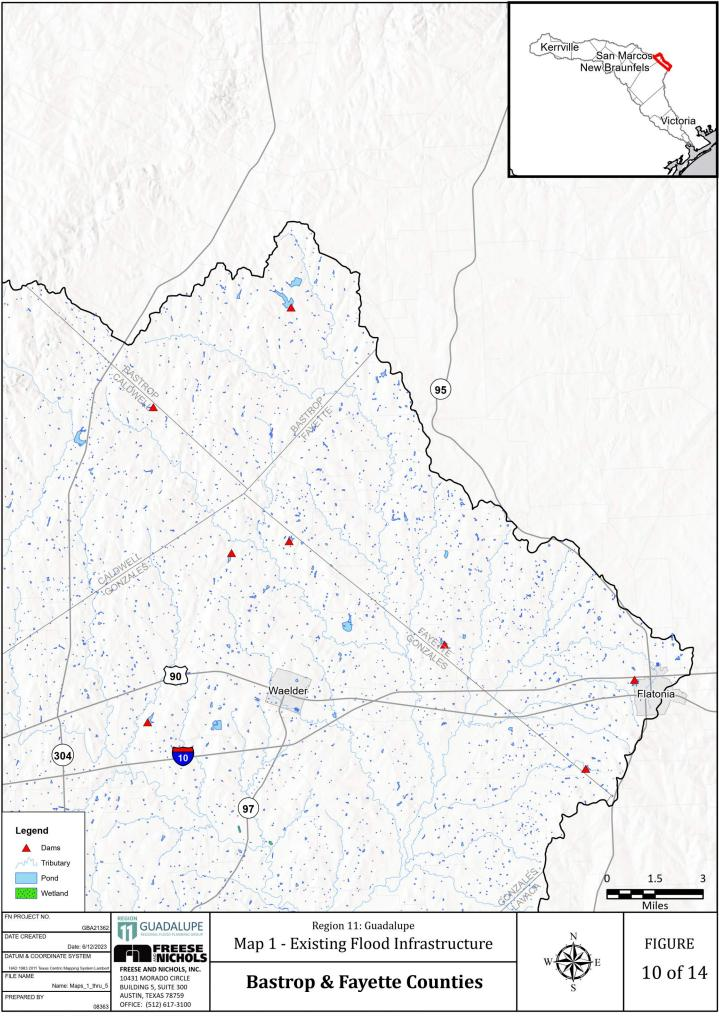
Path: H:\STORMWATER\Final Exhibits\FinalMaps\20230524\_Accessibility\_Update\Maps\_1\_thru\_5.aprx



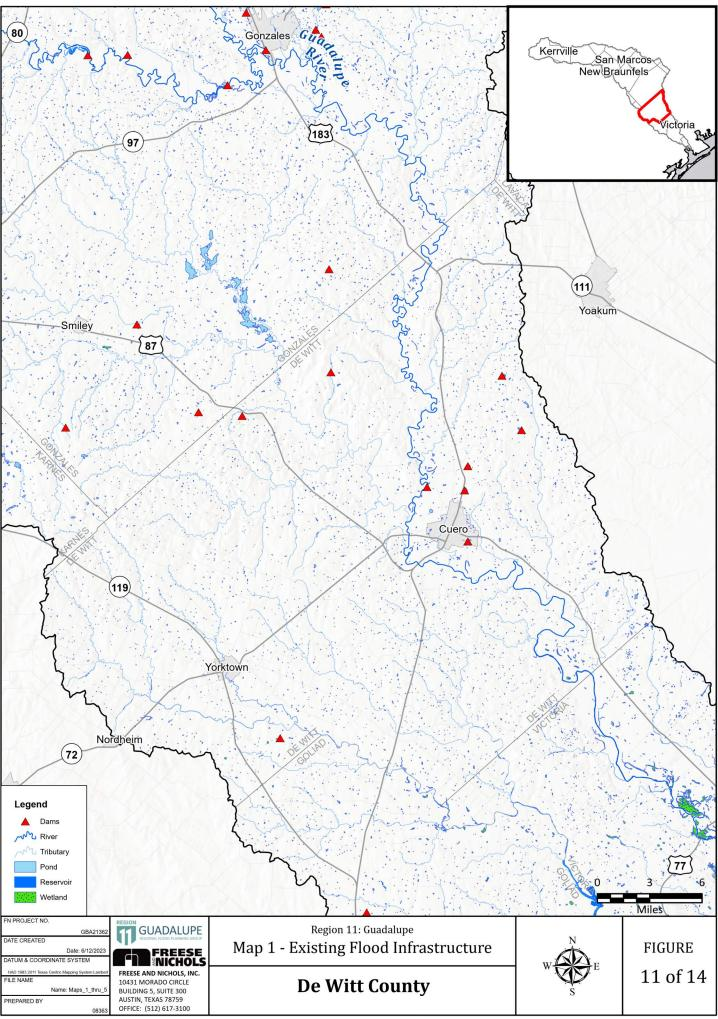
Path: H:\STORMWATER\Final Exhibits\FinalMaps\20230524\_Accessibility\_Update\Maps\_1\_thru\_5.aprx



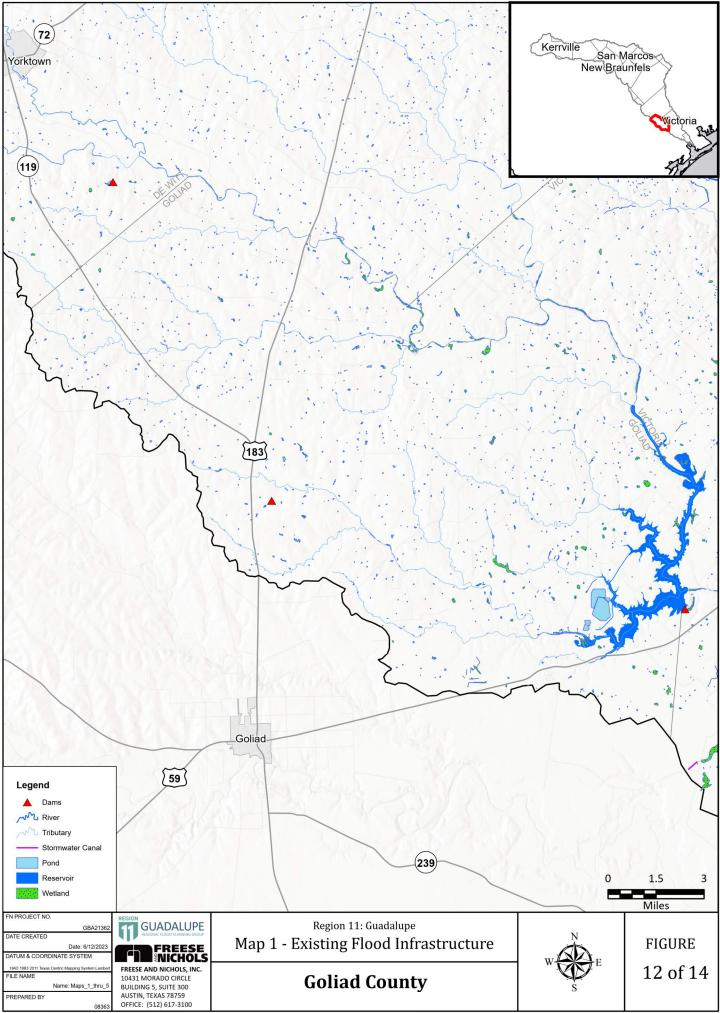
Path: H:\STORMWATER\Final Exhibits\FinalMaps\20230524\_Accessibility\_Update\Maps\_1\_thru\_5.aprx



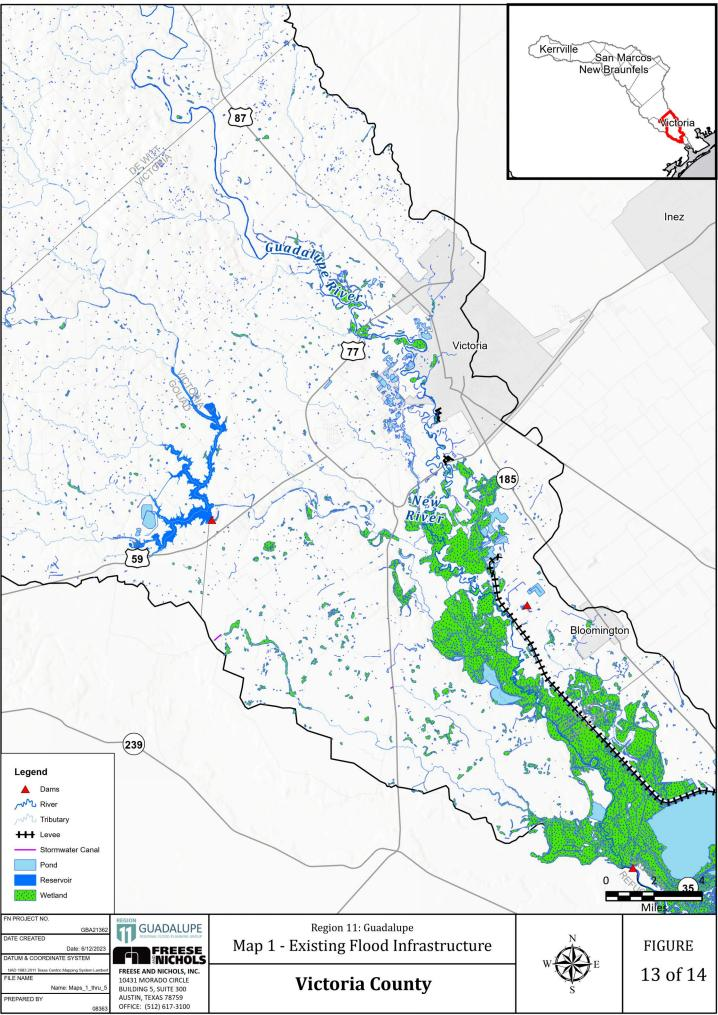
Path: H:\STORMWATER\Final Exhibits\FinalMaps\20230524\_Accessibility\_Update\Maps\_1\_thru\_5.aprx



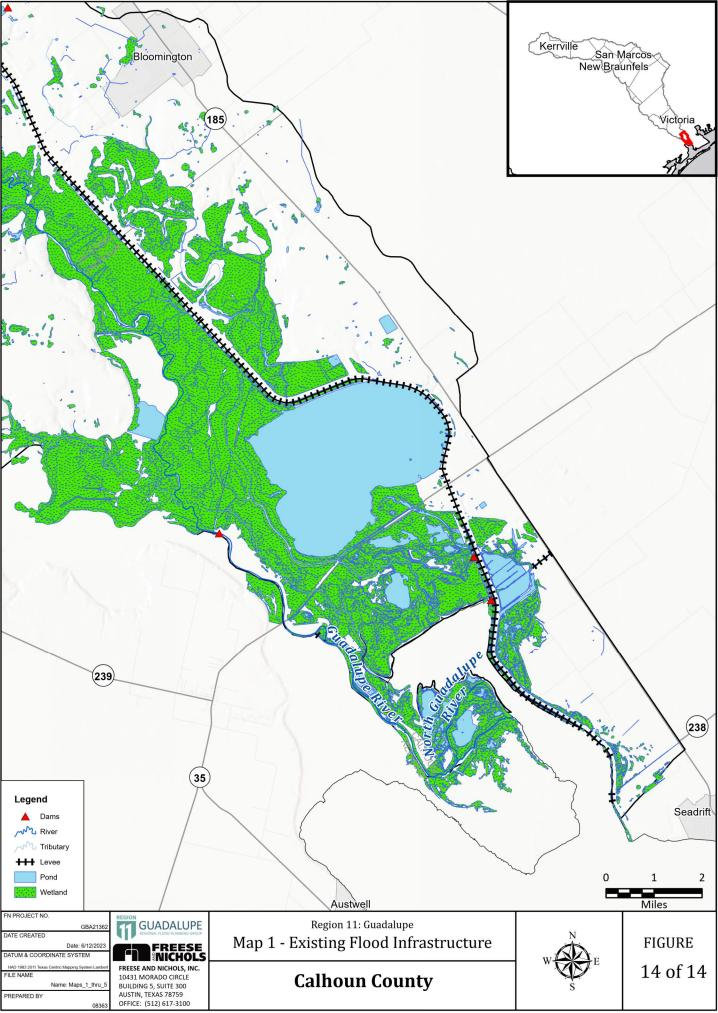
Path: H:\STORMWATER\Final Exhibits\FinalMaps\20230524\_Accessibility\_Update\Maps\_1\_thru\_5.aprx



Path: H:\STORMWATER\Final Exhibits\FinalMaps\20230524\_Accessibility\_Update\Maps\_1\_thru\_5.aprx



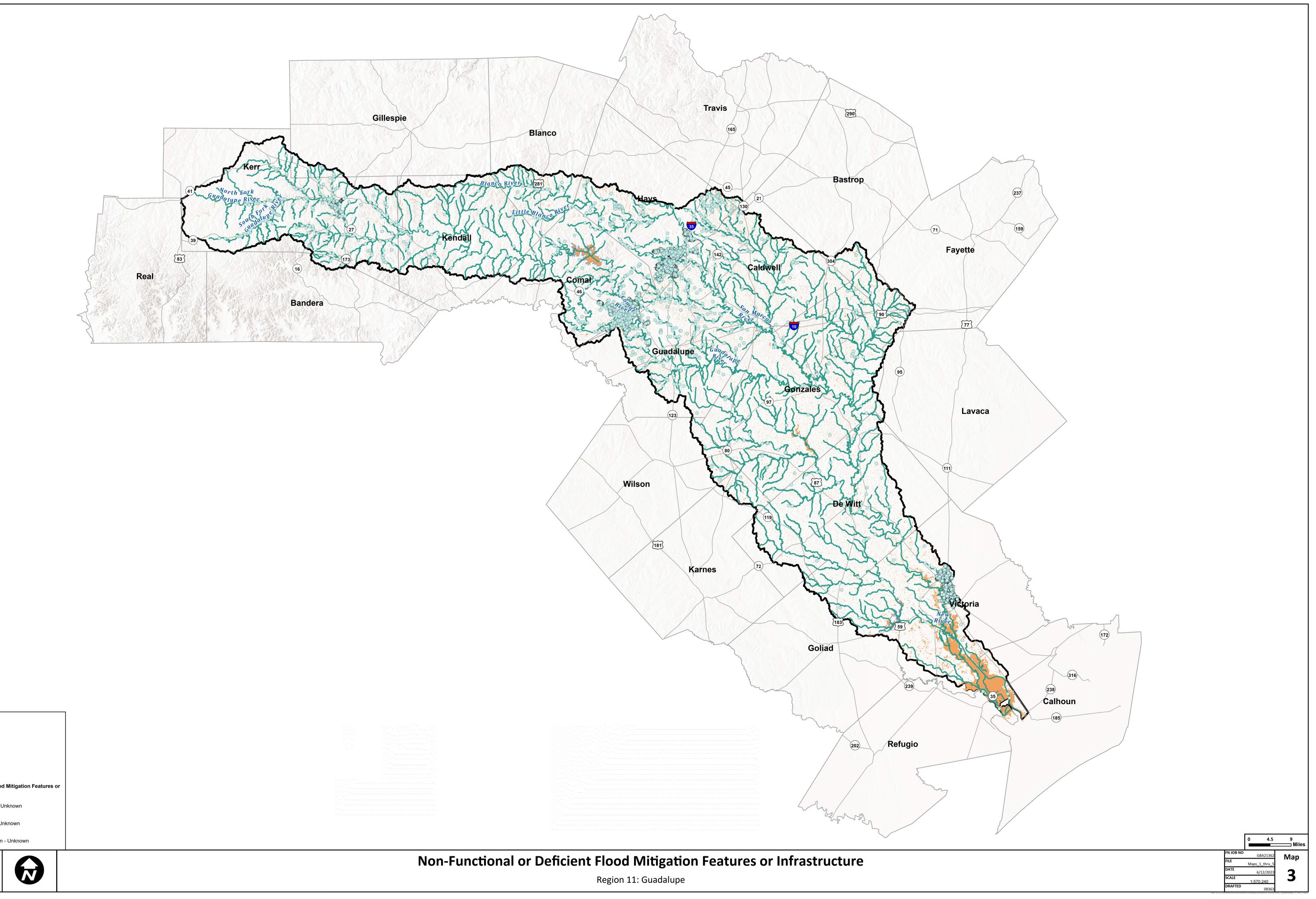
Path: H:\STORMWATER\Final Exhibits\FinalMaps\20230524\_Accessibility\_Update\Maps\_1\_thru\_5.aprx




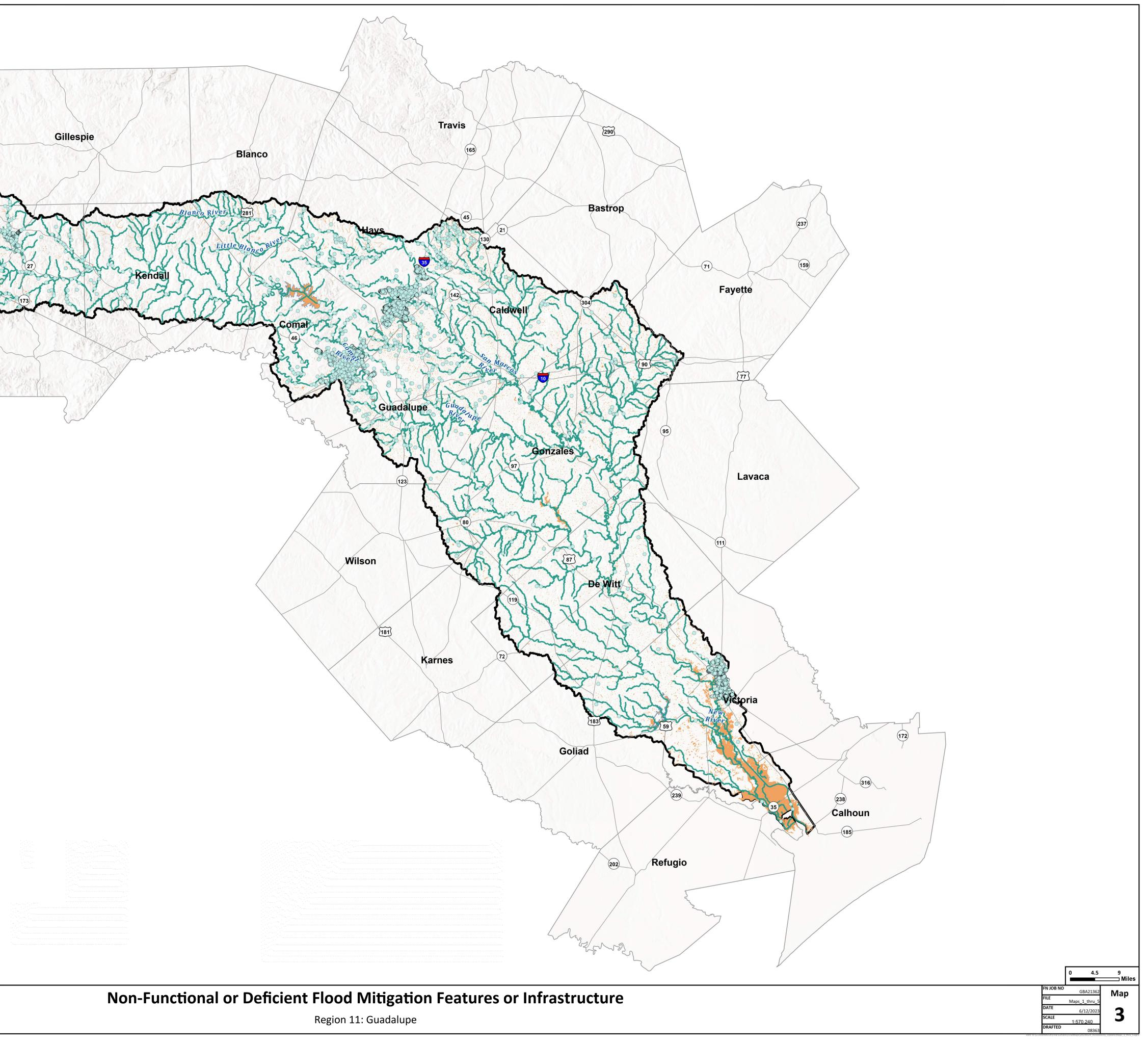
Date Saved: 6/12/2023 2:26 PM

Path: H:\STORMWATER\Final Exhibits\FinalMaps\20230524\_Accessibility\_Update\Maps\_1\_thru\_5.aprx

**Map 3:** Non-Functional or Deficient Flood Mitigation Features or Infrastructure







Appendix 1-B

Map 2: Proposed or Ongoing Flood Mitigation Projects

